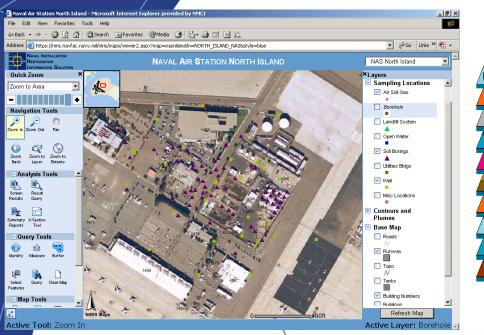


# Naval Installation Restoration Information Solution





Rob Sadorra, MBA, MEng, PE NAVFAC Headquarters

Josh Fortenberry
NAVFAC Engineering Service Center

Federal Remediation Technologies Roundtable Wed May20<sup>th</sup>, 2009

# Agenda



- Overview of Navy Environmental Restoration Program Needs
- NIRIS Components
  - NIRIS Database Network Components
  - Data Checker and NIRIS Electronic Data Deliverables (NEDD)
  - Visualization tools Mapping
- Interoperability
- Summary



# **Environmental Restoration Program Needs**



- •Improve our day-to-day data management
  - Data Management in the cleanup program is a complex process
    - Installation Restoration Program + Munitions Response Program includes nearly 4000 sites
    - About \$300 million per year, with nearly \$3.0 B Cost-to-Complete (CTC)
    - Involves several organizations participating in data collection, assessment, and evaluation of the information.
    - Several regional NAVFAC offices (NAVFAC Facility Engineering Commands – FECs)
    - Terra Bytes of data, 100s of users!
  - -Previous Conditions
    - Data and documents maintained differently between FECs and maintained differently between contractors
    - Managing multiple data structures was extremely costly
    - When new contractors take over, data was lost
    - Paying for duplicate data

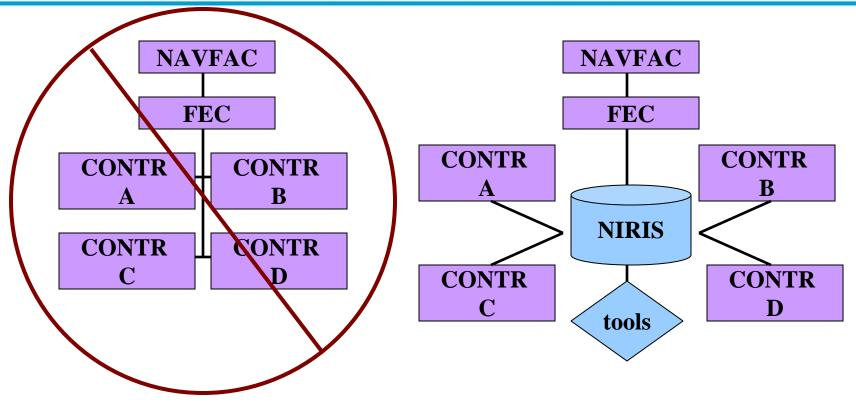
# **Environmental Restoration Program Needs**



- Enhance the utilization of data with available tools and technologies
  - -Visualization and modeling of data for decision-making
  - -Query, analysis and reporting of data
  - -Collaboration with state and federal regulators
  - -Faster availability of the data
- Leverage other data sources
  - -Focus on environmental restoration data
  - -Not in the business of base mapping

# The NIRIS Concept





Two components of the Solution:

- The Data
- Tools and Business Processes

### The NIRIS Concept

- The Data -



- Definition of data needs
  - -Primarily related to field sampling events (i.e. analytical and field data)
- Development of a standardized data structure that will be commonly used by all FECs and support contractors
  - -Enhance data integrity, and availability
  - -Reduce cost of managing multiple structures
- Compliance with DoD Spatial Data Standard for Facilities, Infrastructure, and Environment (SDSFIE)
  - -Facilitate integration with other data systems

### The NIRIS Concept

- Processes and Tools -

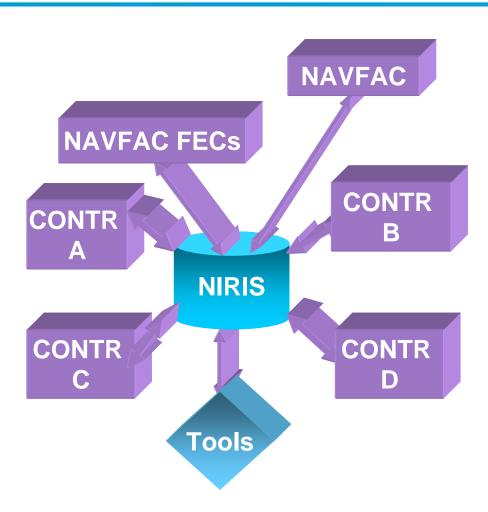


- Process and Tools for inputting and managing data in the system
  - -NIRIS Electronic Data Deliverables (NEDD)
  - **–Labs, Contractors**
  - -Data QA/QC
- Process and Tools for utilizing data
  - -Web based tools for collaboration, querying, analysis, reporting, and visualization of data
  - -Export data to other applications GMS, SURFER, etc.

### NIRIS Concept



- Central management of all Navy and Marine Corps ER project data, documents and records
  - Environmental sample data
  - Munitions Response / Unexploded
     Ordnance Data
  - Spatial Data
  - Land Use Control Data
  - Documents and Reports
- Tools to use data e.g., GIS
- Tools and policies to ensure only quality data gets loaded
  - NIRIS Electronic Data Deliverabel (NEDD)
  - Data Checker







- Overview of Navy Environmental Restoration Program Needs
- NIRIS Components
  - NIRIS Database Network Components
  - Data Checker and NIRIS Electronic Data Deliverables (NEDD)
  - Visualization tools Mapping
- Interoperability
- Summary



### **NIRIS Components**



#### **NIRIS** database

- Stores tabular (analytical) data
- Stores ER specific spatial data



#### Tools to upload data

- Data Checker
- Validates NIRIS Electronic Data Deliverables (NEDDs)

#### Tools to extract and visualize data

- Query Tool (Analytical data)
- Web GIS (ArcIMS)
- Other tools (GMS, SADA, Surfer)

#### **Environmental Document Management System (EDMS)**

Administrative Record, Post Decision, and Site File documents

### NIRIS Database – Navy Specific



### Main component of NIRIS database

- Tabular
  - Updated daily (transactional)
  - Oracle 10g
  - Stores all ER data
  - Audit schema

#### Spatial

- Dynamically updated based on tabular
- Database Link between tabular and spatial
- Audit table to track changes, including deletions
- Automatically triggered when tabular updated

### Network Components – Navy Specific



#### Spatial data is managed using:

- Oracle 10G Enterprise (10.1.2) Geodatabase
- ESRI ArcSDE (Spatial Database Engine) V9.1
- Separate schema for each regional State Plane Coordinate
   System
- All schema use NAD 83
- !!Navy Marine Corps Intranet(NMCI) Compliant!!



# **Agenda**



- Overview of Navy Environmental Restoration Program Needs
- NIRIS Components
  - NIRIS Database Network Components
  - Data Checker and NIRIS Electronic Data Deliverables (NEDD)
  - Visualization tools Mapping
- Interoperability
- Summary



# NIRIS Ensures Only Quality Data is Loaded



#### **Data Checker:**

- Web based
- Ensures only complete data sets of know quality get loaded
- Flags potential errors for data submitter
- Not data validation

### **NEDD General Information**



- Submittal standard for contractors loading ER data
- Approximately 50 tables 10 will be commonly used
- Specify precision, format for data fields
- Example NEDD tables:
  - Analytical Result
  - Borehole
  - Groundwater level
  - Sample
  - Quality Control
- SOP for use

#### **NEDD Tables**



#### NEDD Tables

- Agency
- Analytical Result
- Aguifer
- Aquifer Test
- Biological Specimen
- Biological Survey
- Borehole
- Contractor
- Control Plan Role
- Environmental Measurement Ordnance
- Environmental Project Owner
- Environmental Zone
- Excavation
- Geologic Unit
- Geophysical Anomaly
- Groundwater Level

- Hydro Calculation
- Laboratory
- Land Restriction
- Lithologic Description
   Sample Tracking
- Local Regulation
- Location
- Location Site.
- LUC Implementation
- Measurement Site Zone
- Point of Contact
- Program Contract
- Pump Rate
- Pumping Interval

- QC Results
- Sample
- Sample Site Zone
- Screening Criterion
- Screening Value
- Test Water Level
- Toxicity Testing
- Tracer Injection
- Transect
- Validation Update
- Water Well History
- Well
- Well Construction
- Well Pump

Note: Tables in Bold Type Represent the Most Commonly Used.

### **Example NEDD**

#### ANALYTICAL\_RESULT

This NEDD specification addresses information associated with the sample results (test method, lab sample ID, qualifiers, etc.). One record should be submitted for each result.

	record should be submitted for each result.							
NEDD FIELD &			REQ	EXAMPLE	BUSINESS RULE			
DESCRIPTION	TYPE	SIZE						
CONTRACT_ID Unique contract ID assigned by Division Contracting Office: format is UIC (6 characters) + FY (2 characters) + FAR code (1 character) + Number (4 characters).	Text	13	Yes	D459559365800				
DO_CTO_NUMBER Contract Task Order (CTO) or Delivery Order (DO) number assigned by Navy. Format is NNNN. For example, CTO 12 is recorded as 0012.	Text	4	Yes	0012				
<b>PHASE</b> Task Phase, SubTask Number or Annual Quarter.	Text	8	No	QTR1				
INSTALLATION_ID Unique identifier for installation associated with the sample analyzed.	Text	20	Yes	WHIDBEY	INSTALLATION_ID must be selected from the INSTALLTION_ID Naval Master List.			
SAMPLE_NAME Unique or alternate sample name assigned by the contractor or derived from historical data submittal.	Text	50	Yes	MW-1-11-02- 98				
ANALYTICAL METHOD Analytical Method ID defined in accompanying domain-lookup table.	Text	20	Yes	6010				
LAB_NAME The name of the laboratory that conducted the analysis.	Text	50	Yes	LAUCKS	LAB_NAME must be selected from the LABORATORY_NAME Naval Master List. If LAB_NAME is new, corresponding LAB NEDD must be submitted.			
CONTRACTOR_NAME The name of the contractor or consultant with oversight of sampling.	Text	50	No	CONTRACTOR INC.	CONTRACTOR_NAME must be selected from the CONTRACTOR_NAME Naval Master List. If CONTRACTOR_NAME is new, corresponding CONTRACTOR must be submitted.			
LEACHATE METHOD Data code for the leachate method used on sample.	Text	16	No	SW1310				
SAMPLE BASIS Sample basis of analysis (e.g. wet weight, dry weight etc.).	Text	16	No	DRY				
EXTRACTION METHOD Data code for the extraction method used on the sample.	Text	16	No	FLTRES				



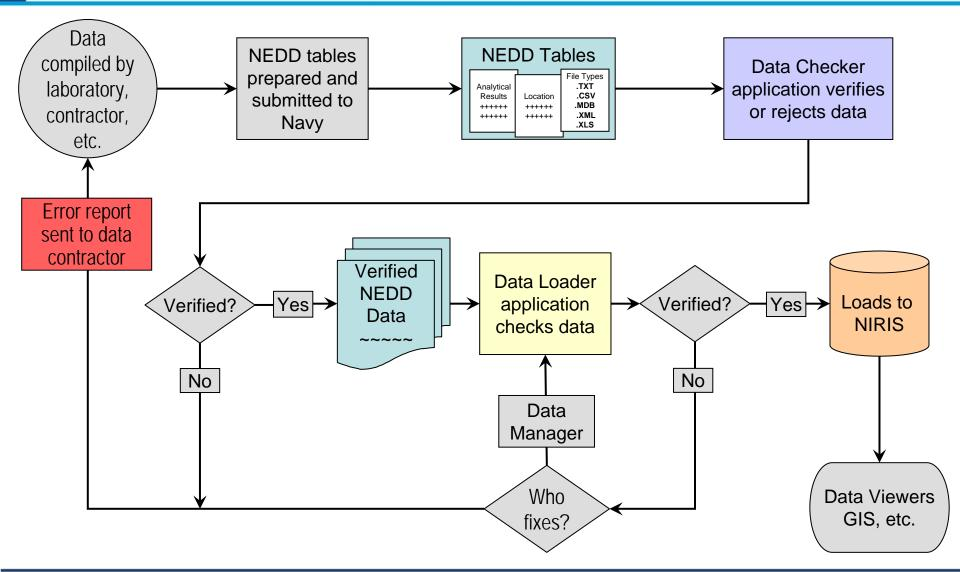
ANALYTICAL_RESULT	This NEDD specification addresses information associated with the sample results (test method, lab sample ID, qualifiers, etc.). One record should be submitted for each result.				
NEDD FIELD & DESCRIPTION	DATA TYPE		REQ	EXAMPLE	BUSINESS RULE
CONTRACT_ID Unique contract ID assigned by Division Contracting Office: format is UIC (6 characters) + FY (2 characters) + FAR code (1 character) + Number (4 characters).	Text	13	Yes	D459559365800	
DO_CTO_NUMBER Contract Task Order (CTO) or Delivery Order (DO) number assigned by Navy. Format is NNNN. For example, CTO 12 is recorded as 0012.	Text	4	Yes	0012	
<b>PHASE</b> Task Phase, SubTask Number or Annual Quarter.	Text	8	No	QTR1	
INSTALLATION_ID Unique identifier for installation associated with the sample analyzed.	Text	20	Yes	WHIDBEY	INSTALLATION_ID must be selected from the INSTALLTION_ID Naval Master List.
SAMPLE_NAME Unique or alternate sample name assigned by the contractor or derived from historical data submittal.	Text	50	Yes	MW-1-11-02- 98	
ANALYTICAL METHOD Analytical Method ID defined in accompanying domain-lookup table.	Text	20	Yes	6010	



LAB_NAME The name of the labor conducted the analysi		Value	Description					
		D91AVSM	Draft 1991 Determination of acid volatile in sediment leachate					
		DISWAT	Leaching of analyte from soil samples using distilled water.					
Th:	ONTRACTOR_NAME e name of the contr	M1311	Modified toxicity characteristic leaching procedure - water leachate					
sampling.		SW1310	Extraction procedure (EP) toxicity test method and structural integrity procedure.					
		SW1310A	Extraction procedure (EP) toxicity test method					
		SW1311	Toxicity characteristic leaching procedure					
LEACHATE METHOD Data code for the lead		SW1312	Synthetic Precipitation leaching procedure					
met	ethod used on samp		SW-924 leaching procedure					
Sa	mple basis of analyset weight, dry weight	TRN	Transition					
EX	TRACTION METHO	WET	California Waste Extraction Test (WET)					
	ethod used on the sa	ample.						

### Overview of NAVFAC Data Flow Process





# **Agenda**



- Overview of Navy Environmental Restoration Program Needs
- NIRIS Components
  - NIRIS Database Network Components
  - Data Checker and NIRIS Electronic Data Deliverables (NEDD)
  - Visualization tools Mapping
- Interoperability
- Summary



### **Visualization Tools - Mapping**

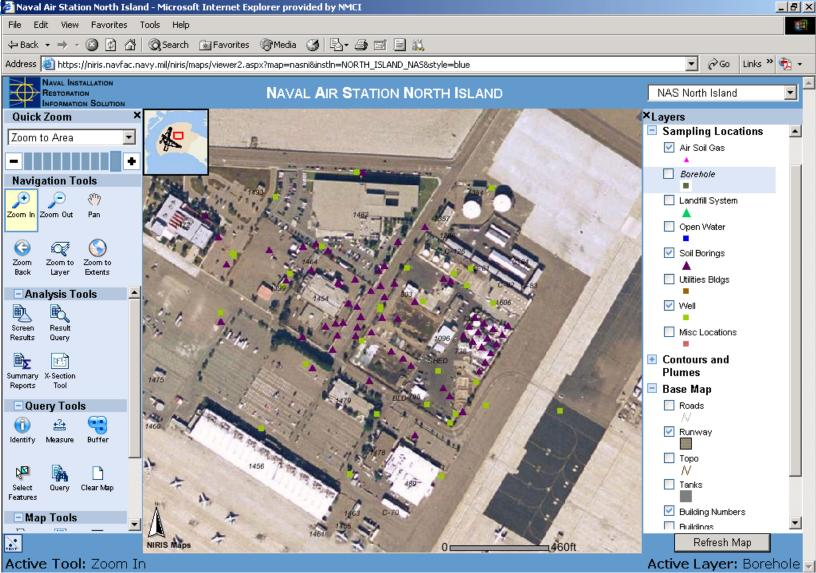


#### WebGIS

- **–ESRI ArcIMS**, preset functionality
- –Easy access
- -Data is dynamically updated
- –Only works over intranet
- Desktop GIS via Citrix (eGIS)
  - -ArcGIS 9.1, all the features you learned with customized tools
  - Citrix account required
  - -May be used online, or data export allows data to be used in desktop GIS
  - -Not dynamically updated, but RPM can request update

### Demo of Web GIS





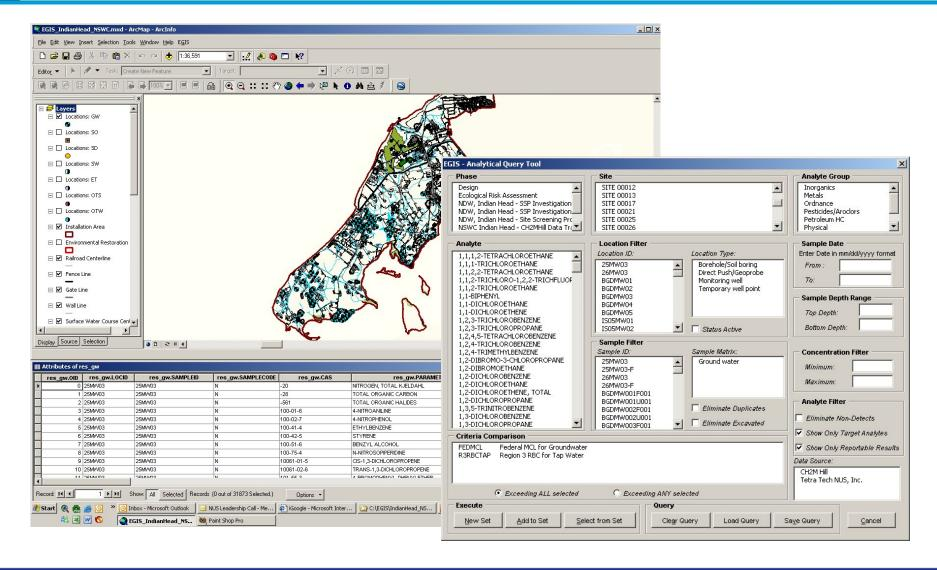
### **EGIS Menu Bar**



E <u>G</u> IS	
EGIS Help	
Display Samples By Media  Analytical Query Tool	Analytical
Close Analytical Tables  Add Feature Theme(s)  Add Image Theme(s)	Spatial
Post Location Ids  Post Analytical Results  Push Selection to Table	GIS
Site Manager Building Locator	Facility
Time Trend Chart Export Records To Excel Create Map Layout	Process Tools
Clear All Text Elements Facility Information	

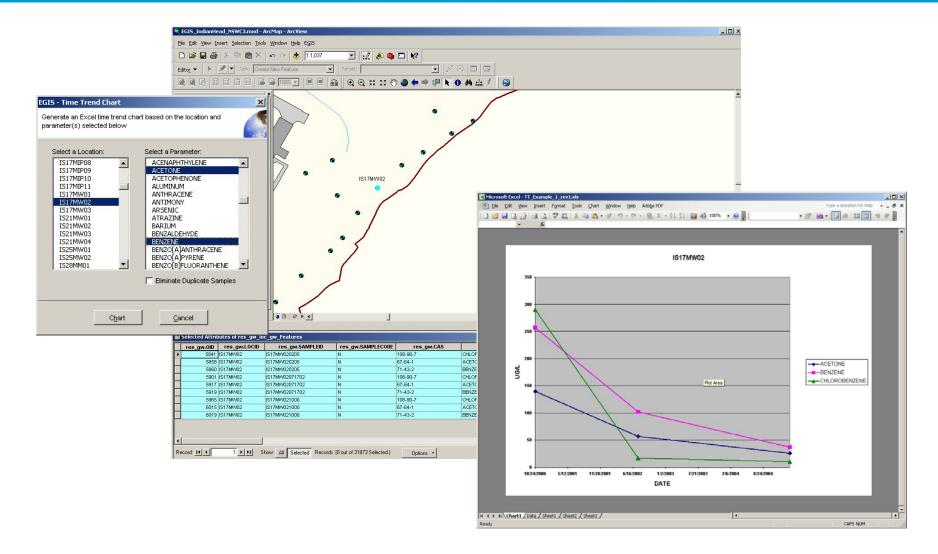
# **EGIS Analytical Query Tool**





### **Time Trend**





# Agenda



- Overview of Navy Environmental Restoration Program Needs
- NIRIS Components
  - NIRIS Database Network Components
  - Data Checker and NIRIS Electronic Data Deliverables (NEDD)
  - Visualization tools Mapping
- Interoperability
- Summary



### Interoperability



#### Invested in Interoperability early on:

- Key ID fields from other enterprise databases
- Centralized, Uniform database
- Spatial Data Standard compliance

#### Interoperability allows:

- Sharing, leveraging of data
  - Asset Management Business Line: Regional Shore Installation Management System (RSIMS)
  - NIRIS provides ER data e.g., IR site boundaries, Land Use Controls
  - RSIMS provides base boundaries, buildings
- Roll up of ER program data
  - GeoReadiness Repository

# **Agenda**



- Overview of Navy Environmental Restoration Program
- NIRIS Components
  - NIRIS Database Network Components
  - Data Checker and NIRIS Electronic Data Deliverables (NEDD)
  - Visualization tools Mapping
- Interoperability
- Summary



### Summary



- NIRIS uses common business practices to manage, access, and view NAVFAC Environmental Restoration (ER) Program information:
  - ✓ IRP and MRP analytical and spatial data
  - ✓ Documents (including the Administrative Record, Post Decision, and Site Files)
- Using GIS and web-based applications in a consistent and cost-effective manner

**Naval** Installation Restoration Information Solution